



Lynn Township, Lincoln County, SD

We will sell the following at public auction at the land site located off the I-29 Davis-Hurley Exit # 59, less than 1/8th mile west on US Highway 18.

Beck Property LLC, Owner

Thursday, May 19, 2022 at 10:30 AM



LAND & REALTY

Joel R. Westra

Broker Centerville, SD 605-310-6941

712-440-2526

Joel A. Westra

Broker Associate Chancellor, SD 605-957-5222 **Blake Zomer** Online Rep. Rock Valley, IA

Mark Zomer

Zomer Auction

Rock Valley, IA

712-460-2552

Phil Eggers

Broker Associate Renner, SD 605-351-5438 Pete Atkins

Broker Associate Tea, SD 605-351-9847

Lincoln County, SD Land Auction

144.36 +/- Acres of Lynn Township farmland Over 1900 feet of US Highway 18 frontage Over 2000 feet of I-29 frontage Land sold with 3 building eligibilities

We will sell the following at public auction at the land site located off the I-29 Davis-Hurley Exit # 59, less than 1/8th mile west on US Highway 18.

Auctioneer's Note: Located just south of Sioux Falls, this land offers opportunities for those looking to expand their farming operation or to purchase as an investment. The southern border of the land includes over 1900 feet of US Highway 18 frontage and over 2000 feet of I-29 frontage on the eastern boundary. The land is in close proximity to grain elevators and ethanol plants and will be sold with three building eligibilities. The land is leased for 2022 crop year and the seller will credit the buyer at closing the 2022 crop lease payment. The land has a soil rating of .777 and according to Surety/AgriData a productivity rating of 77.3. Predominate soils include Wentworth-Chancellor silty clay loam, 0-2 percent slopes and Chancellor-Wakonda-Tetonka complex. The FSA estimates there is approximately 128.30 acres of cropland with a 69.57 acre corn base/142 PLC yield and a 58.73 acre soybean base/42 PLC yield. A certified wetland determination has been completed. Taxes: \$3,011.76. For more information, pictures, drone video, and online bidding visit: www.westraauction.com.

Legal Description: Gov Lots 1 & 2 except .98 acre road & Lot H-2, H-3 & Beck's Addition SW 1/4, 31-98-50, Lincoln County, SD.



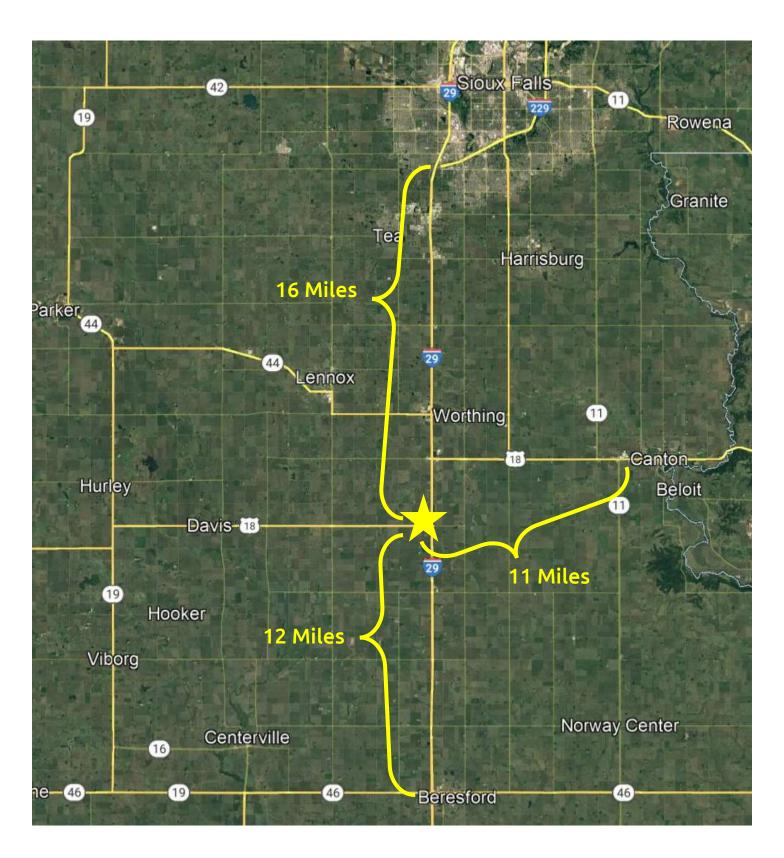
TERMS: 15% nonrefundable down payment day of sale with the balance due at closing on or before June 28, 2022. Possession at closing subject to 2022 lease. Title insurance and closing costs split 50/50 between buyer and seller. 2021 taxes due in 2022 to be paid by the seller. 2022 taxes due in 2023 to be paid by the buyer. The acres in this property are based on acres stated in the county tax records with acres to be understood to be "more or less". The seller does not warranty or guarantee that the existing fences lie on the true and correct boundary and new fencing, if any, will be the responsibility of the purchaser pursuant to SD statutes. Any lines on maps are for informational purposes only and are not guaranteed to be actual boundary lines of the property. The property is sold in as-is condition and as a cash sale with no financing contingency. Sold subject to existing easements, restrictions, reservations, or highway of record, if any. Information is deemed to be correct but it is not guaranteed. All prospective buyers are encouraged to inspect the property and verify all data provided. Statements made the day of sale take precedence over all written advertising. Real Estate licensees are agents for the seller. Sold subject to confirmation of owner.

For maps, pictures, drone video, online bidding, and more information visit: www.westraauction.com

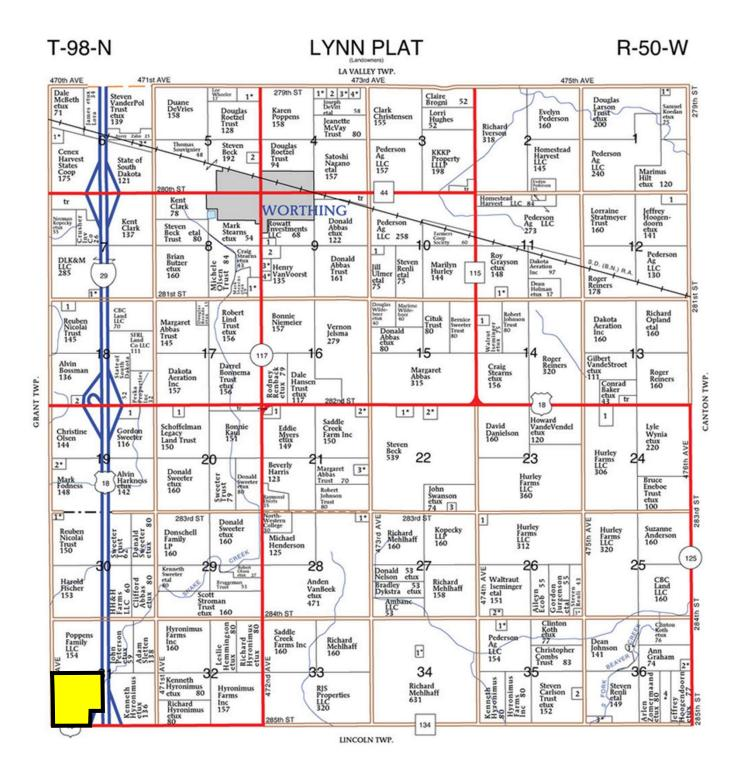
Beck Property, LLC, Owner

Joel R. Westra, Auctioneer, Centerville, SD 605-310-6941
Joel A. Westra, Auctioneer, Chancellor, SD 605-957-5222
Mark Zomer, Auctioneer, Rock Valley, IA 712-470-2526
Pete Atkins, Broker Associate, Tea, SD 605-351-9847
Blake Zomer, Online Representative, Rock Valley, IA 712-460-2552



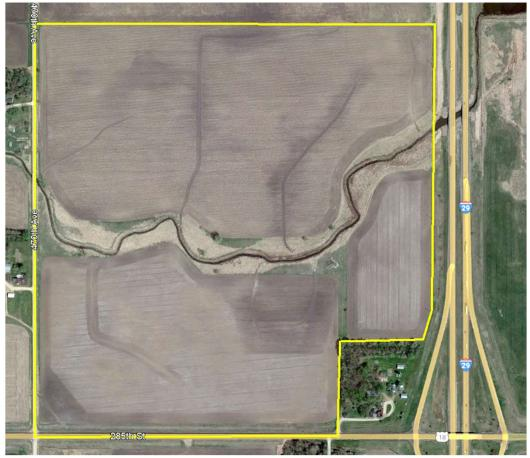


















United States Department of Agriculture Lincoln County, SD

PLSS: 31_98N_50W

Farm:

1 inch equals 692 feet

Wetland Determination Identifiers

Common Land Units

///. Non Cropland

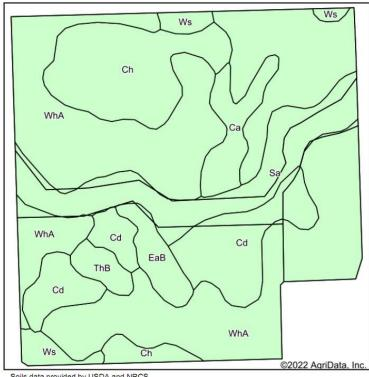
United States Department of Agriculture (USDA) Farm Service Agency (FSA) maps are for FSA Program administration only. This map does not represent a legal survey or reflect actual ownership; rather it dep the Information provided by the producer andior National Agricultural imagery Program (NAIP). The producer accepts the data has be and assumed all risks associated with its use. USDA-FSA assumes no responsibility for actual or consequential damage incurred as a result of any user's reliance on this data outside FSA Programs. Wetland indentifiers do not represent the size, shape or specific determination of Refer to your original determination (CRA-DS and attached maps) for exact boundaries and determinations or contact NRCS.

2021 Ortho-Photography - Not to Scale

November 2, 2021



Soils Map





State: South Dakota County: Lincoln 31-98N-50W Location: Township: Lynn

Acres: 143.83 Date: 4/13/2022







Soils data	provided b	y USDA	and	NRCS.
------------	------------	--------	-----	-------

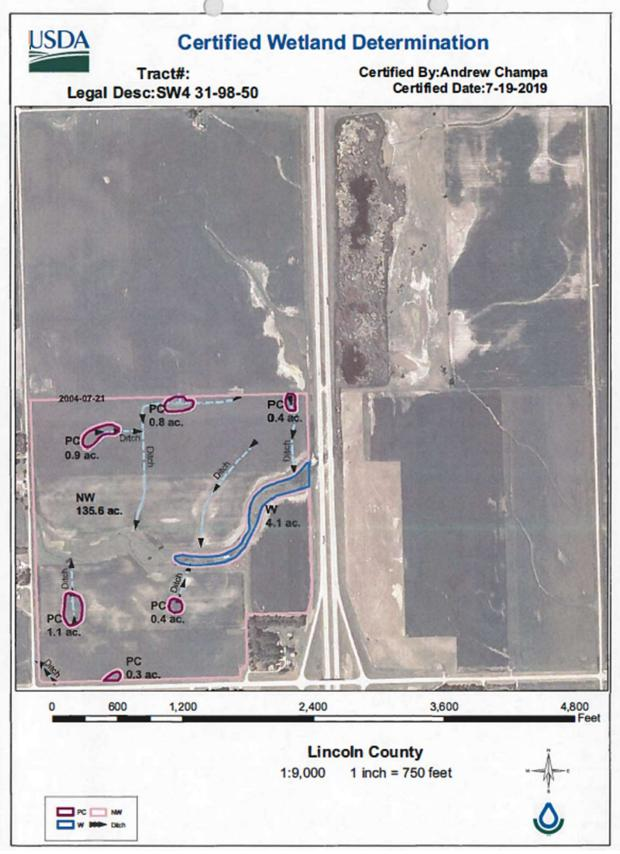
Code	Soil Description	Acres	Percent of field	Non-Irr Class *c	Irr Class *c	Productivity Index	Alfalfa hay Tons	Barley Bu	Corn Bu	Soybeans Bu	Spring wheat Bu	*n NCCPI Soybeans
WhA	Wentworth-Chancellor silty clay loams, 0 to 2 percent slopes	75.34	52.4%	lw		88	4,1	51	98	37	36	56
Ch	Chancellor-Wakonda- Tetonka complex	18.47	12.8%	llw		78	2.6	36	81	28	25	41
Cd	Chancellor-Viborg silty clay loams	17.40	12.1%	llw		87	3.7	47	94	35	33	47
Sa	Salmo silty clay loam, very wet	16.60	11.5%	IVw		33	0.2	10	34	9	6	35
Ca	Chancellor-Tetonka complex, 0 to 2 percent slopes	5.68	3.9%	llw		75						51
EaB	Egan silty clay loam, 3 to 6 percent slopes	4.08	2.8%	lle		82	4.5	50	90	34	35	61
Ws	Worthing silty clay loam, 0 to 1 percent slopes	3.76	2.6%	Vw		30						4
ThB	Thurman loamy fine sand, terrace, 2 to 6 percent slopes	2.50	1.7%	IVe	IVe	46						30
	15	Weight	ed Average	1.82	0.07	77.3	3.1	39.6	79.6	29.2	27.7	*n 48.7

^{*}n: The aggregation method is "Weighted Average using all components"

Soils data provided by USDA and NRCS.



^{*}c: Using Capabilities Class Dominant Condition Aggregation Method





SOUTH DAKOTA

LINCOLN

USDA United States Department of Agriculture

Farm Service Agency

FARM: 1152 Prepared: 4/12/22 8:11 AM

Crop Year: 2022

Form: FSA-156EZ

See Page 2 for non-discriminatory Statements.

Abbreviated 156 Farm Record

46-083-427, 46-083-651, 46-083-1152, 46-083-1832, 46-083-3012, 46-083-3837, 46-083-3903, 46-083-5331, Farms Associated with Operator:

46-083-5489, 46-083-5794, 46-083-6402, 46-083-6403, 46-083-7188, 46-083-8265, 46-083-8269

CRP Contract Number(s) Recon ID : None Transferred From : None ARCPLC G/I/F Eligibility : Eligible

	Farm Land Data								
Farmland	Cropland	DCP Cropland	WBP	WRP	CRP	GRP	Sugarcane	Farm Status	Number Of Tracts
142.50	128.30	128.30	0.00	0.00	0.00	0.00	0.00	Active	1
State Conservation	Other Conservation	Effective DCP Cropland	Double Cropped		MPL	Acre Election	EWP	DCP Ag.Rel. Activity	Broken From Native Sod
0.00	0.00	128.30	0.	00	0.00		0.00	0.00	0.00

Crop Election Choice						
ARC Individual	ARC County	Price Loss Coverage				
CORN, SOYBN	None	None				

DCP Crop Data							
Crop Name Base Acres CCC-505 CRP Reduction Acres PLC Yield							
Com	69.57	0.00	142				
Soybeans	58.73	0.00	42				

TOTAL 128.30 0.00

NOTES

Tract Number

: D9 SW4 31 98 50 Description FSA Physical Location : SOUTH DAKOTA/LINCOLN ANSI Physical Location : SOUTH DAKOTA/LINCOLN

BIA Unit Range Number :

HEL Status : NHEL: No agricultural commodity planted on undetermined fields

Wetland Status : Tract contains a wetland or farmed wetland

WL Violations : None

: BECK PROPERTY LLC Owners

Other Producers : None : None Recon ID

Tract Land Data								
Farm Land	Cropland	DCP Cropland	WBP	WRP	CRP	GRP	Sugarcane	
142.50	128.30	128.30	0.00	0.00	0.00	0.00	0.00	
State Conservation	Other Conservation	Effective DCP Cropland	Double Cropped	MPL	EWP	DCP Ag. Rel Activity	Broken From Native Sod	
0.00	0.00	128.30	0.00	0.00	0.00	0.00	0.00	



Page: 1 of 2

SOUTH DAKOTA

Form: FSA-156EZ

LINCOLN

USDA United States Department of Agriculture Farm Service Agency

Crop Year: 2022

FARM: 1152

Prepared: 4/12/22 8:11 AM

Abbreviated 156 Farm Record

DCP Crop Data

Tract 1415 Continued ...

Crop Name	Base Acres	CCC-505 CRP Reduction Acres	PLC Yield
Com	69.57	0.00	142
Soybeans	58.73	0.00	42

TOTAL 128.30 0.00

NOTES

In accordance with Federal civil rights law and U.S. Department of Agriculture (USDA) civil rights regulations and policies, the USDA, its Agencies, offices, and employees, and institutions participating in or administering USDA programs are prohibited from discriminating based on race, color, national origin, religion, sex, gender identity (including gender expression), sexual orientation, disability, age, marital status, formed dentity from a public assistance program, policial beliefs, or reprisal or retailation for prior civil rights activity, in any program or activity conducted or funded by USDA (not all bases apply to all programs). Remedies and complaint filing deadlines vary by program or incident.

Persons with disabilities who require alternative means of communication for program information (e.g., Braille, large print, audiotape, American Sign Language, etc.) should contact the responsible Agency or USDA's TARGET Center at (202) 720-2600 (voice and TTY) or contact USDA through the Federal Relay Service at (500) 677-6330. Additionally, program information may be made available in languages other than English.

To file a program discrimination complaint, complete the USDA Program Discrimination Complaint Form, AD-3027, found online at https://doi.org/10.1007/ntm/ in the program discrimination complaint form, and at any USDA office or write a letter addressed to USDA and provide in the letter all of the information requested in the form. To request a copy of the complaint form, call (656) 633-9992. Submit your completed form or letter to USDA by: (1) malt: U.S. Department of Agriculture Office of the Assistant Socretary for CVI Rights 1400 independence Avenue, SW Washington, D.C. 2026/9410; (2) fax: (202) 690-7442; or (3) e-mail: grocarum intakel@usda.gog. USDA is an equal opportunity-provider, employer, and lender.



Page: 2 of 2



Our auctions are not about us.
They're about you and your lifetime investments.
As the real estate landscape evolves, one thing
We guarantee is that you can trust us to
get the job done right.

We strongly believe that selling land and property is about more than a profit. It's about the process from start-to-finish. And, our process is led with integrity, trust, and honesty. The relationships we've built over the years are the proof that our process works.



Joel R. Westra 605.310.6941 joel@westraauction.com



Phil Eggers 605.351.5438 phil@westraauction.com



Joel A. Westra 605.957.5222 joelawestra@westraauction.com



Jonathan Hagena 605.728.7282 jonathan@westraauction.com



Visit our website to learn more, read the auction listing, and view photos:

